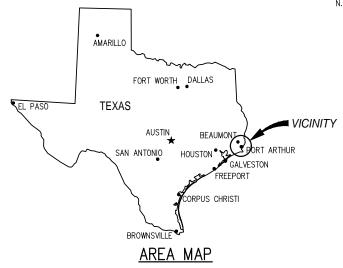


<u>VICINITY MAP</u>

30° 04'49" N 94° 05'18" W



LANIER & ASSOCIATES CONSULTING ENGINEERS

INCORPORATED

LA: EF-1120

TX: F-2981

NEW ORLEANS • BEAUMONT • CORPUS CHRISTI • HOUSTON

PORT OF BEAUMONT

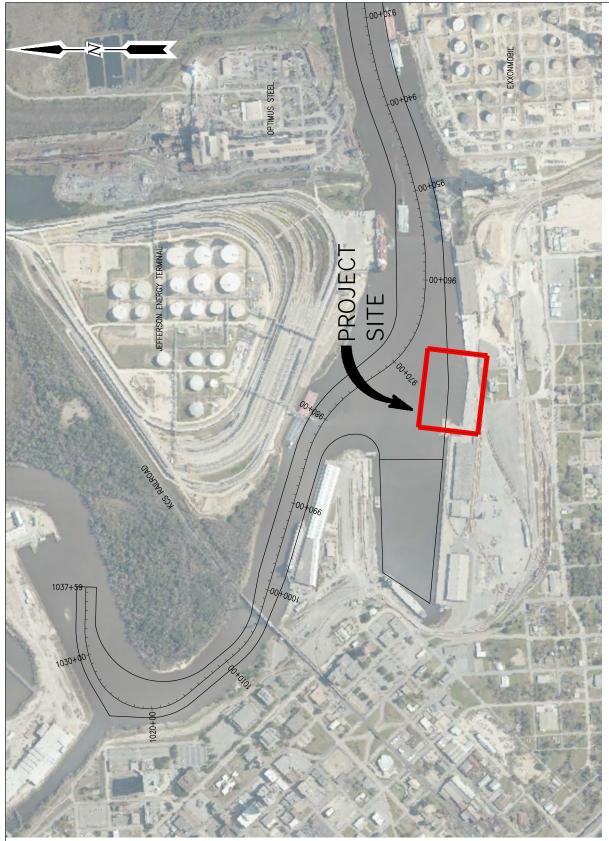
LOT 6 BARGE DOCK SWG-1997-01754 VICINITY MAP

DATE_	JAN '23
DESIGN	JES
DRAWN	TMH
CHECK.	DLC
JOB NO	12398
SHEET	No.
1	or 6

TEXAS

REV

J:\12000S\12398 POB LOT 6\DRAWINGS\PERMIT\12398-P1.DWG



PLAN AND LOCATION SCALE: 1' = 1000' OVERALL EXISTING 200

LANIER & ASSOCIATES CONSULTING ENGINEERS INCORPORATED

TX: F-2981

LA: EF-1120

NEW ORLEANS • BEAUMONT • CORPUS CHRISTI • HOUSTON

PORT OF BEAUMONT

DATE JAN '23 DESIGN DRAWN . CHECK _ ТМН CHECK DLC
JOB NO 12398

REV

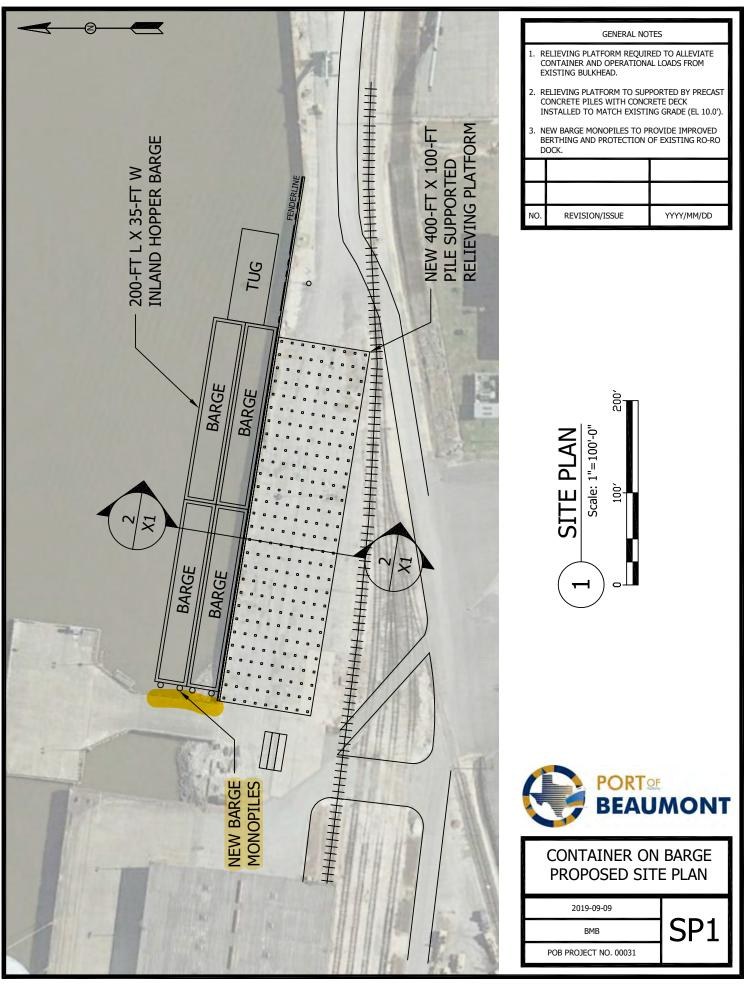
SHEET No.

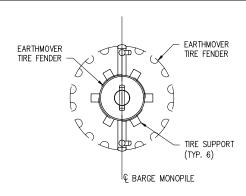
2 OF 6

BEAUMONT

LOT 6 BARGE DOCK SWG-1997-01754 SITE PLAN AND LOCATION MAP

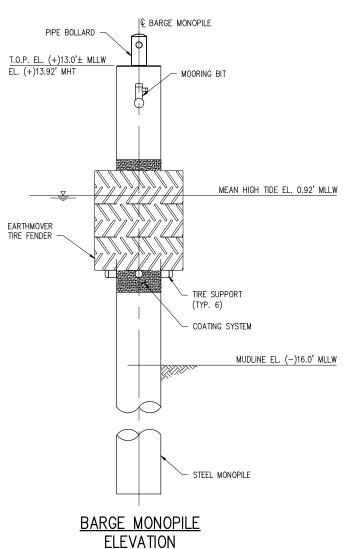






BARGE MONOPILE PLAN

N.T.S.



N.T.S. (4 REQUIRED) NOTE: 0.00' MLLW = 0.92' MHT



LANIER & ASSOCIATES CONSULTING ENGINEERS

INCORPORATED

LA: EF-1120

TX: F-2981

NEW ORLEANS • BEAUMONT • CORPUS CHRISTI • HOUSTON

	PORT OF BEAUMONT
BEAUMONT	

TEXAS

LOT 6 BARGE DOCK SWG-1997-01754 DOLPHIN DETAIL

DATE JAN '23
DESIGN JES
DRAWNTMH
CHECK DLC
JOB NO 12398
SHEET No.
6 OF 6

REV